# Shire of Nungarin

66 Railway Ave (on the main street) PH: 9046 5006 E: admin@nungarin.wa.gov.au

#### Accommodation

Shire of Nungarin Caravan Park Danberrin Rd opposite the Rec. Centre PH: 9046 5006 E: admin@nungarin.wa.gov.au

The Woolshed Hotel 58 Railway Ave (on the main street) PH: 9046 5084 E: thewoolshedhotel@gmail.com

**McCorry's Old Hotel + B & B / Camping** McCorry Rd, just outside Nungarin For Information phone the Shire 9046 5006

# **Public Toilets**

Railway Ave (on the main street) - next to the CWA building & also behind the Tourist Information Bay sign

# **RV Dump Point**

Entry just off the Nungarin-Wyalkatchem Rd - opposite the CWA building.

# 24 Hour EFTPOS Fuel

Railway Ave (on the main street) opposite Mitchell Tce

## Information

Nungarin Visitor Centre, CRC & Australia Post Agency 28 Railway Ave (on the main street) PH: 9046 5400 E: nungarin@crc.net.au

# Annual Mangowine Concert & Harvest Festival



Held on the first weekend in October every year. Musical entertainment plus a picnic basket & free buses from Nungarin. Warm up with the Friday night Museum fundraiser dinner & afterwards enjoy the famous Nungarin

Wheatbelt Markets on Sunday morning. For your VIP Tickets and Info contact Gary Coumbe on 0447 465037 or coumbe1@bordernet.com.au.



# NUNGARIN

# Only 3 hours from Perth !



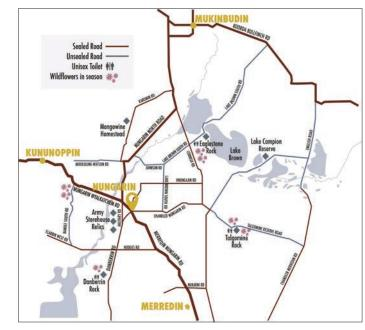






Camping at Eaglestone Rock Campfire photo above by Kylie Gee www.indigostormphotography.com


Nungarin boasts an extensive network of reserves and salt lake systems as well as amazing built heritage. It really is the perfect place to go for a picturesque & interesting camping holiday. Check out our rocks and enjoy beautiful wildflowers in season while you explore. We are only 40 kilometres from Merredin & the Great Eastern Highway.







www.pioneerspathway.com.au





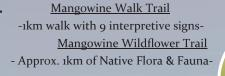
Mangowine Homestead - (08) 9046 5149 or 0427 190 795 - *Opening Hours:* Monday, Tuesday, Thursday & Friday 1.00pm – 4.00pm Saturday, Sunday & Public Holidays 10.00am - 4.00pm CLOSED WEDNESDAY

Shady Caravan Park On Site

-Powered & unpowered sites-



Mangowine Pioneer Jane Adams







Group Bookings Made in Advance THE BAANDEE CWA RESTROOM Is available upon request for morning or afternoon tea. PH: (08) 9046 5149 or 0427 190 795

## Nungarin Heritage Machinery & Army Museum

Phone: (o8) 9046 5040 Email: nungarinheritage@bigpond.com Website: www.nungarinmuseum.com.au



The Nungarin Heritage Machinery and Army Museum is housed in an original massive Army Vehicle Workshop building, constructed in Nungarin in 1942-43 as part of Australia's defence in WWII.



The Museum is now a veritable feast of Army machinery, military and agricultural history including:

-10th Light Horse Collection --Rare Dingo Scout Car--Replica Aunty Jim's Shop-Doll Collection--Bren-Gun Carrier--C.W.A Display-



# Nungarin Nature & Heritage Trail

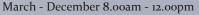


The Nungarin Nature & Heritage Trail is a 2 or 3 km interpretive trail commencing just outside the Nungarin Heritage Machinery & Army Museum. It features trail markers & signage, as well as two park benches at points along the trail.

# www.nungarin.wa.gov.au



Nungarin Wheafbelf Markets Stall Bookings - (08) 9046 5174 nungarinwheatbeltmarkets@gmail.com First Sunday of each month



Our markets offer the discerning shopper the opportunity to shop till they drop. With a huge variety of stalls that is ever growing and with **FREE TRAIN RIDES** at every market there is something for everyone.



# Army Storehouse Relics

Drive down Military Road just outside of Nungarin to discover the remains of a number of WWII military storehouses looming

incongruously from local farm land.





### Photo by www.facebook.com/ DCAerialphoto/





Lake Brown Photo by www.facebook.com/ DCAerialphoto/

Eaglestone Rock

Enjoy Eaglestone, Talgomine & Danberrin Rocks which all offer free camping, picnic tables, BBQ facilities & a unisex toilet, & take in gorgeous wildflowers in season while you stretch your legs. Eaglestone Rock (25 kms from Nungarin) offers fantastic

views & is surrounded by the amazing Lake Brown. Talgomine is 24 kms from Nungarin & Danberrin Rock only 14 kms from Nungarin.

Outside cover Eaglestone Rock photo & inside spread photo by Kylie Gee http://www.indigostormphotography.com